



## Cardno (NSW/ACT) Pty Ltd

ABN 95 001 145 035

Level 9 The Forum 203 Pacific Highway St Leonards NSW 2065 Australia

Telephone: 02 9496 7700 Facsimile: 02 9439 5170 International: +61 2 9496 7700

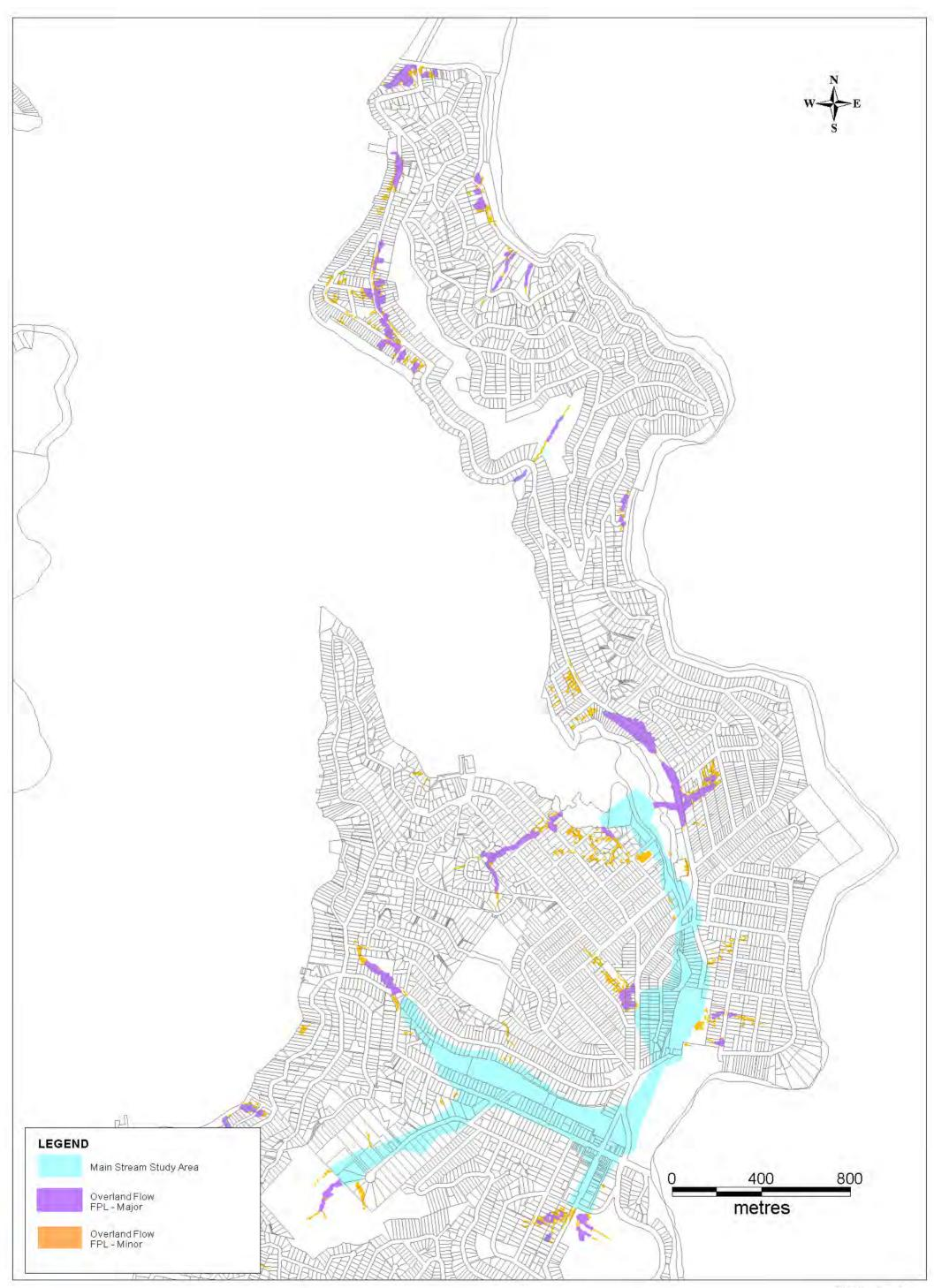
> sydney@cardno.com.au www.cardno.com.au

Report No \_\_\_\_\_

Document Control:						
Version	Status	Date	Author		Reviewer	
			Name	Initials	Name	Initials
1	Working Paper 1 - Draft	19 March 2012	Tina Fang	TF	Rhys Thomson	RST
1	Working Paper 2 - Draft	31 May 2012	Tina Fang	TF	Rhys Thomson	RST
1	Working Paper 3 - Draft	30 July 2012	Tina Fang	TF	Rhys Thomson	RST
1	Draft Working Paper 4 - Draft	24 August 2012	Tina Fang	TF	Rhys Thomson	RST
1	Draft for Exhibition	3 September 2012	Tina Fang	TF	Rhys Thomson	RST
2	Draft for Exhibition	4 September 2012	Tina Fang	TF	Rhys Thomson	RST
3	Final for Council Approval	11 October 2013	Martin Griffin	MG	Emma Maratea	EM
4	Final	17 October 2013	Martin Griffin	MG	Emma Maratea	ERM

"© 2012 Cardno (NSW/ACT) Pty Ltd All Rights Reserved. Copyright in the whole and every part of this document belongs to Cardno (NSW/ACT) Pty Ltd and may not be used, sold, transferred, copied or reproduced in whole or in part in any manner or form or in or on any media to any person without the prior written consent of Cardno (NSW/ACT) Pty Ltd."

File Ref: W:\\_Current Projects\4936-Pittwater FS\Reports\Report-v4\W4936-Pittwater Report V4-Volume2.doc



C Cardno

Pittwater Overland Flow Flood Study and Mapping

FIGURE - 13.1a MODELA (AVALON) - FPL EXTENTS

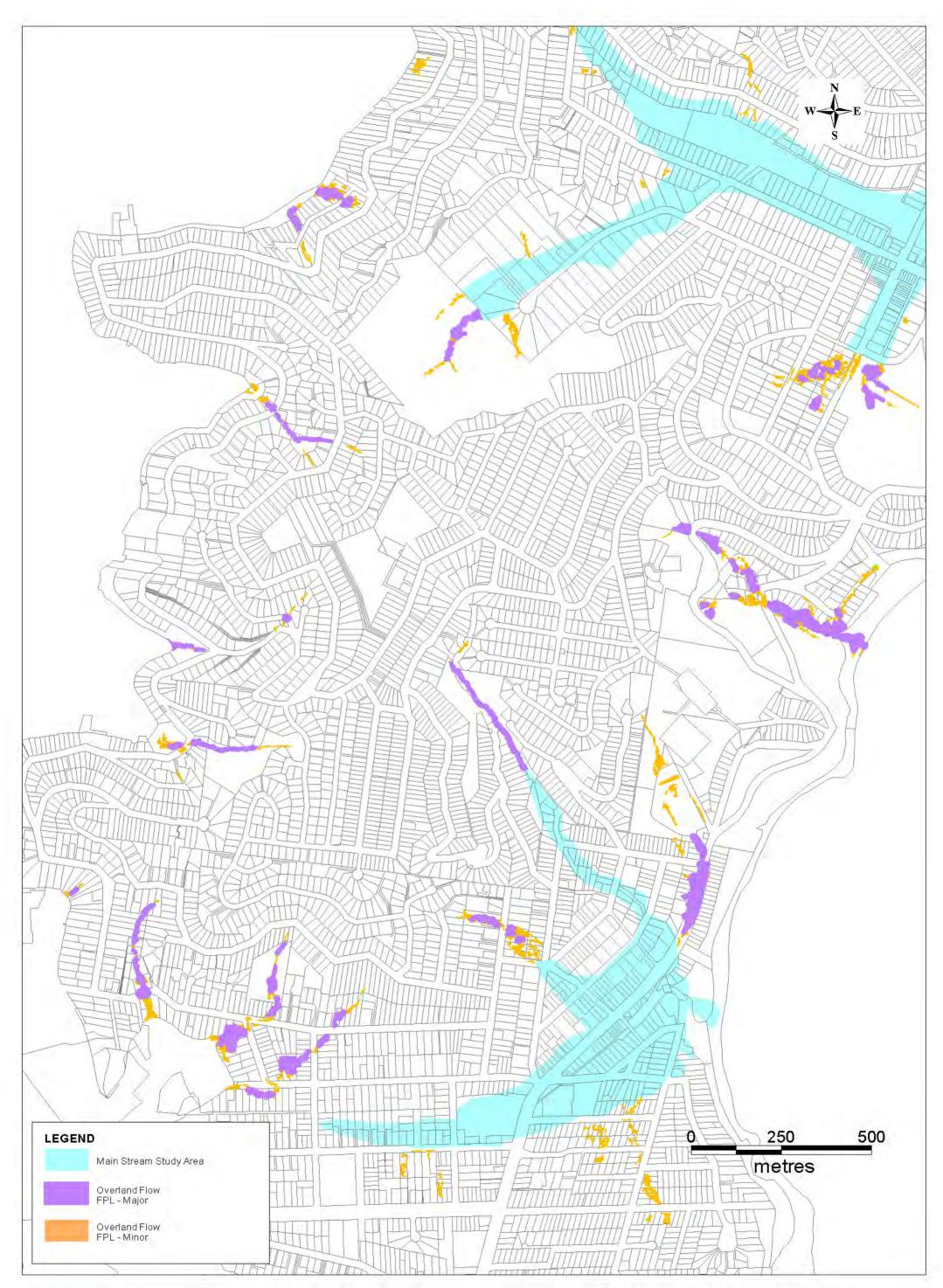




FIGURE - 13.1b MODEL B (NEWPORT) - FPL EXTENTS

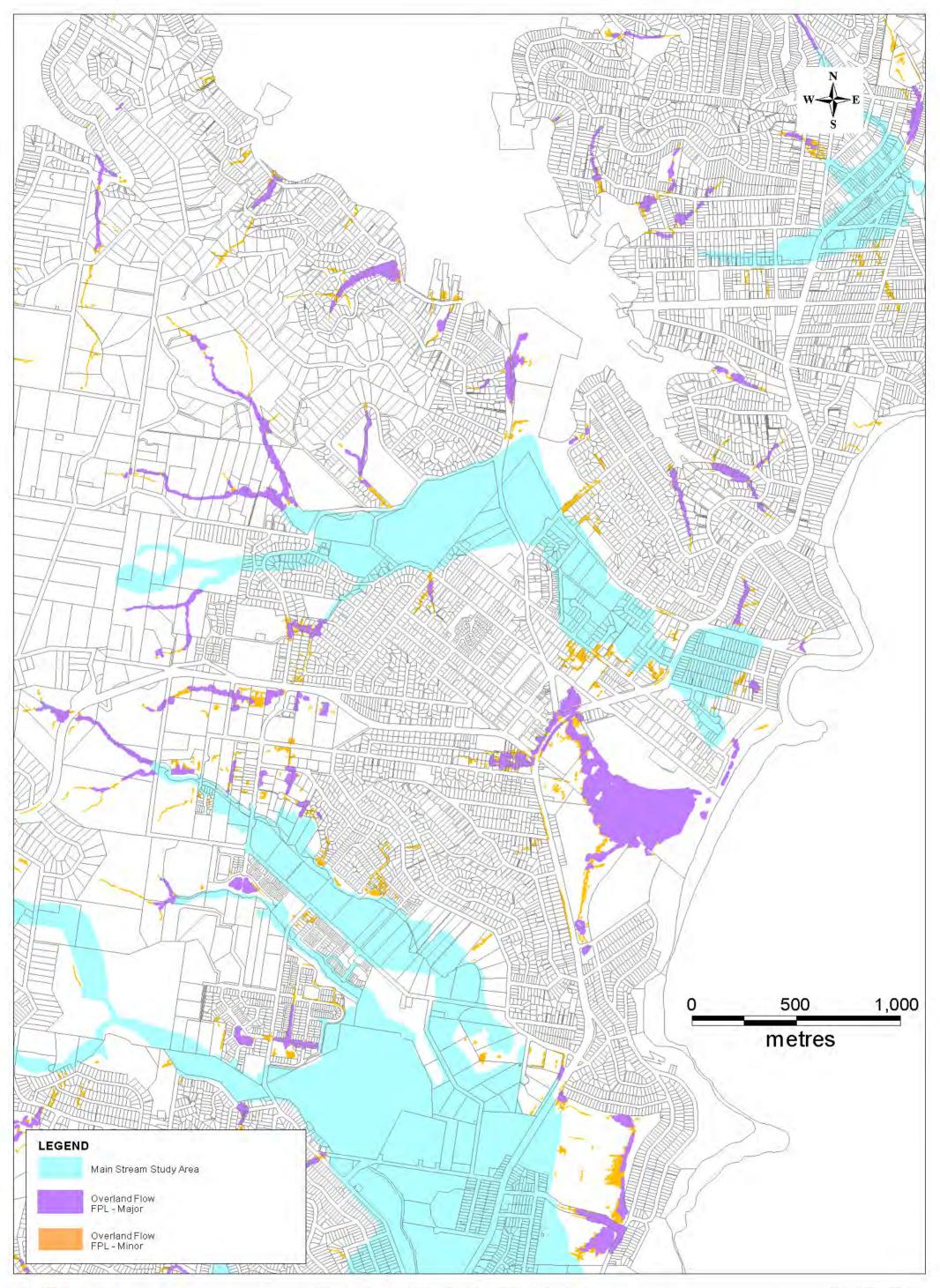




FIGURE - 13.1c MODEL C (MONA VALE) - FPL EXTENTS

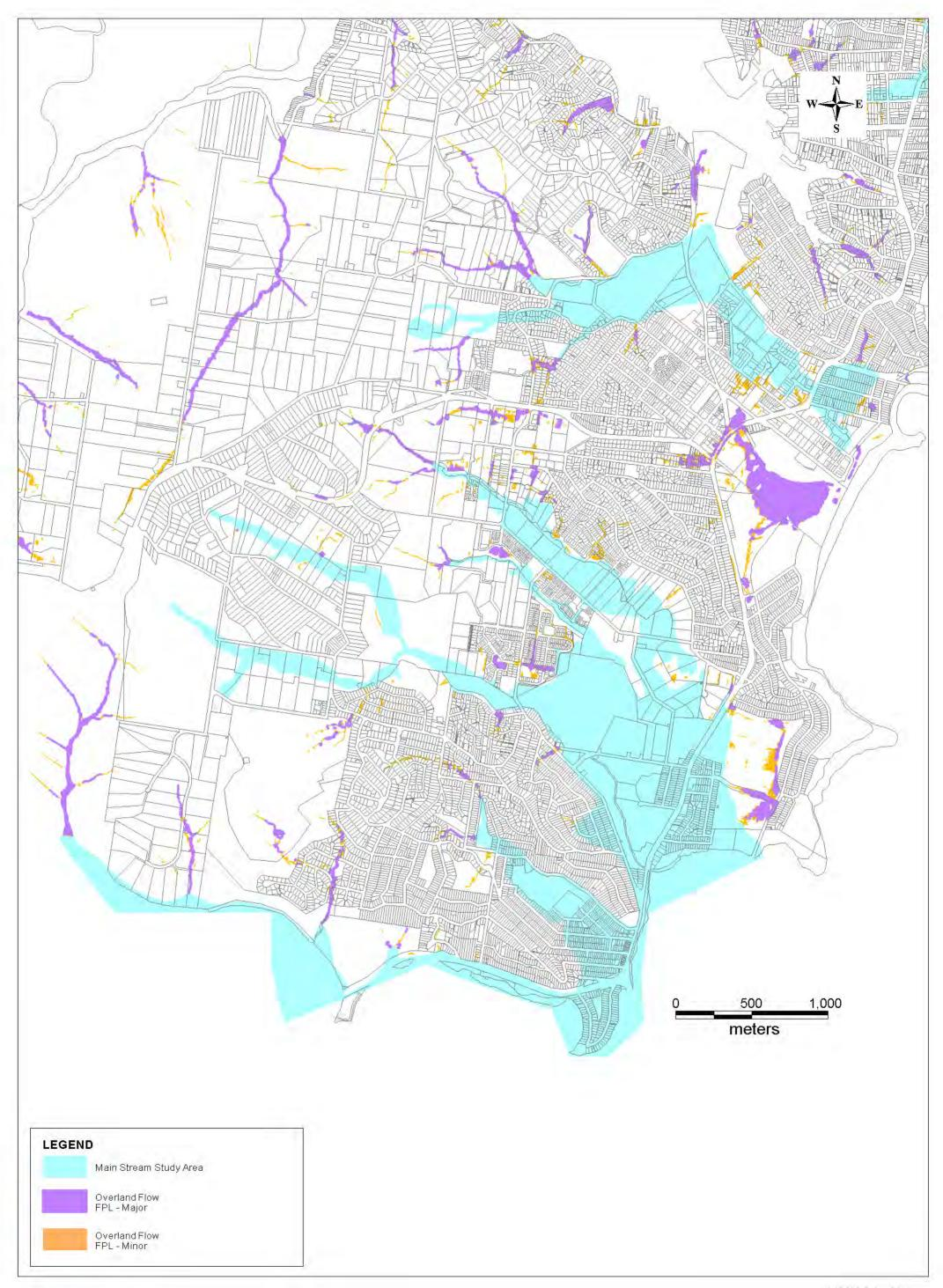




FIGURE - 13.1d MODEL D (WARRIEWOOD & NARRABEEN) FPL EXTENTS

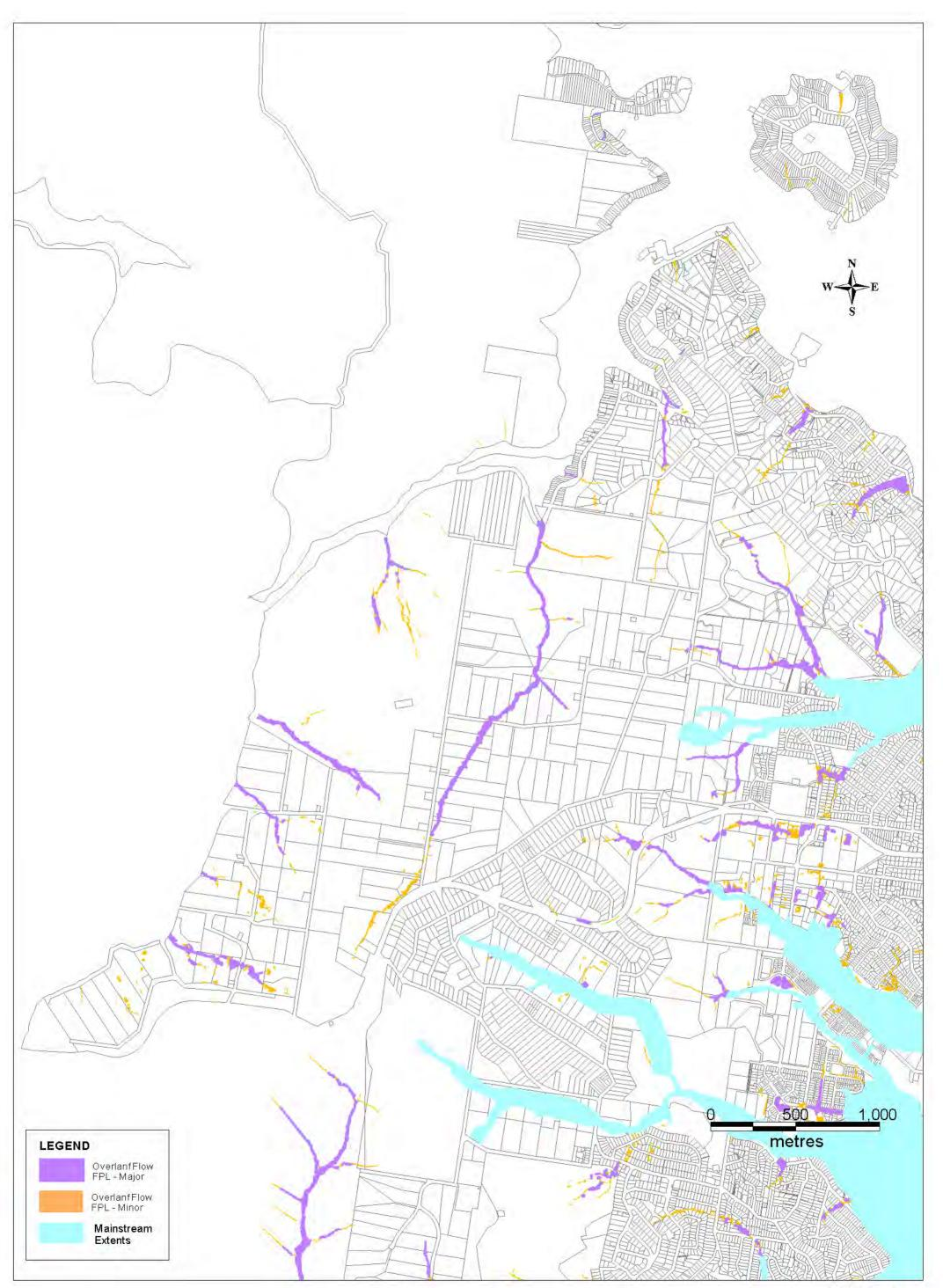




FIGURE - 13.1e MODEL E (INGLESIDE) - FPL EXTENTS

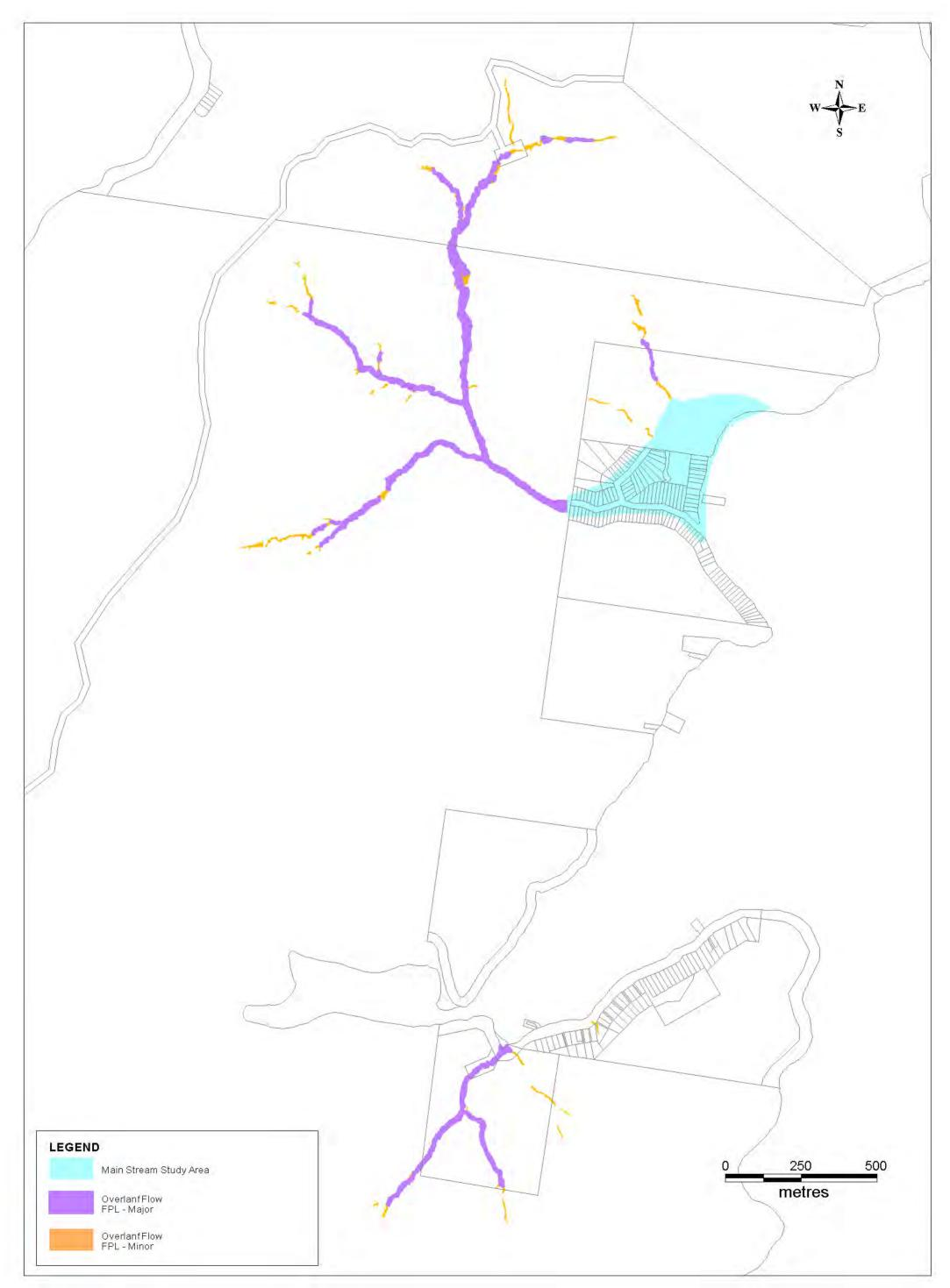
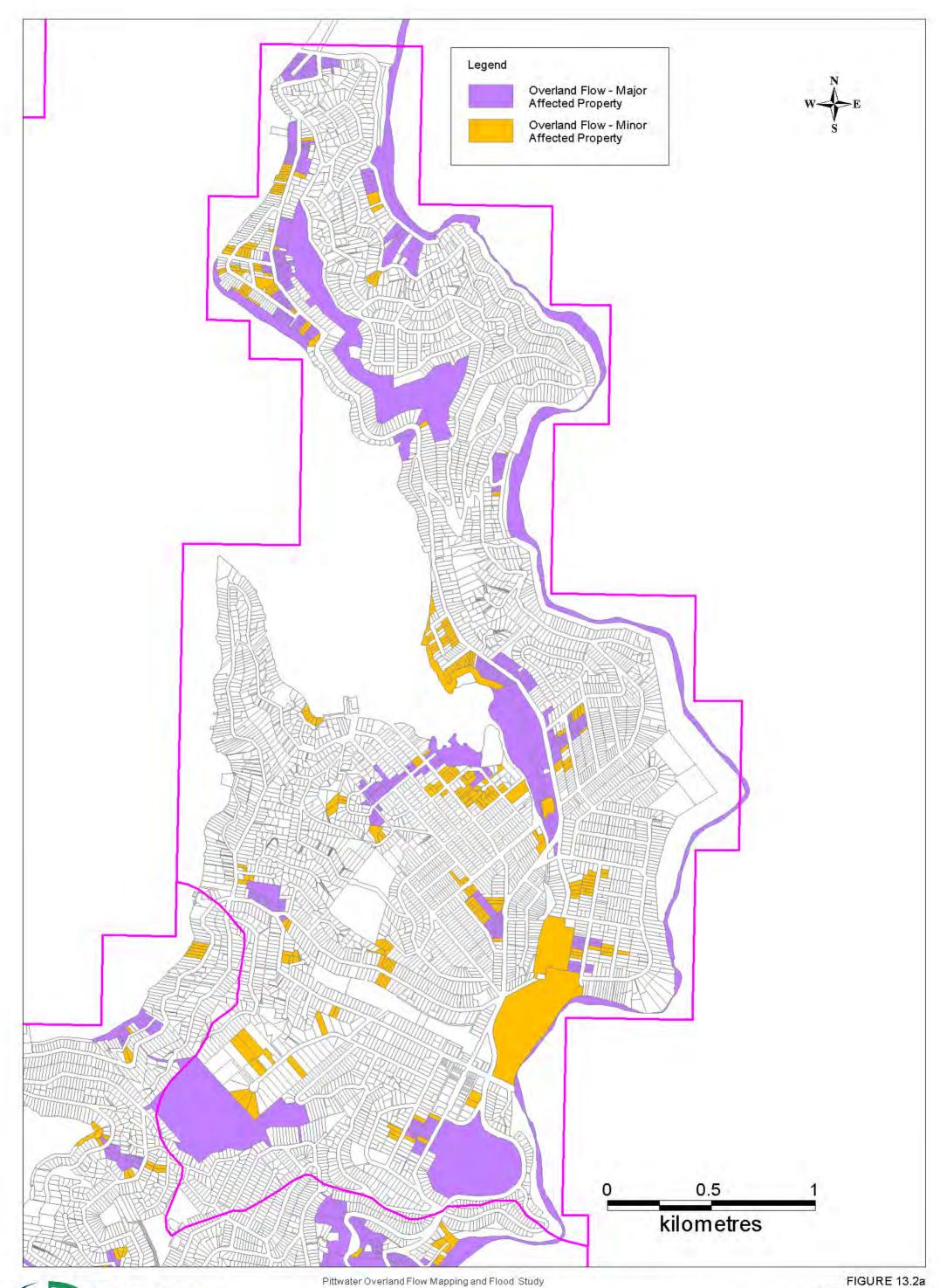




FIGURE - 13.1fg MODEL F & G (GREAT MACKEREL & COASTERS RETREAT) - FPL EXTENTS



C Cardno

FIGURE 13.2a MODEL A - AVALON FPL - PROPERTY FLOODING MAP

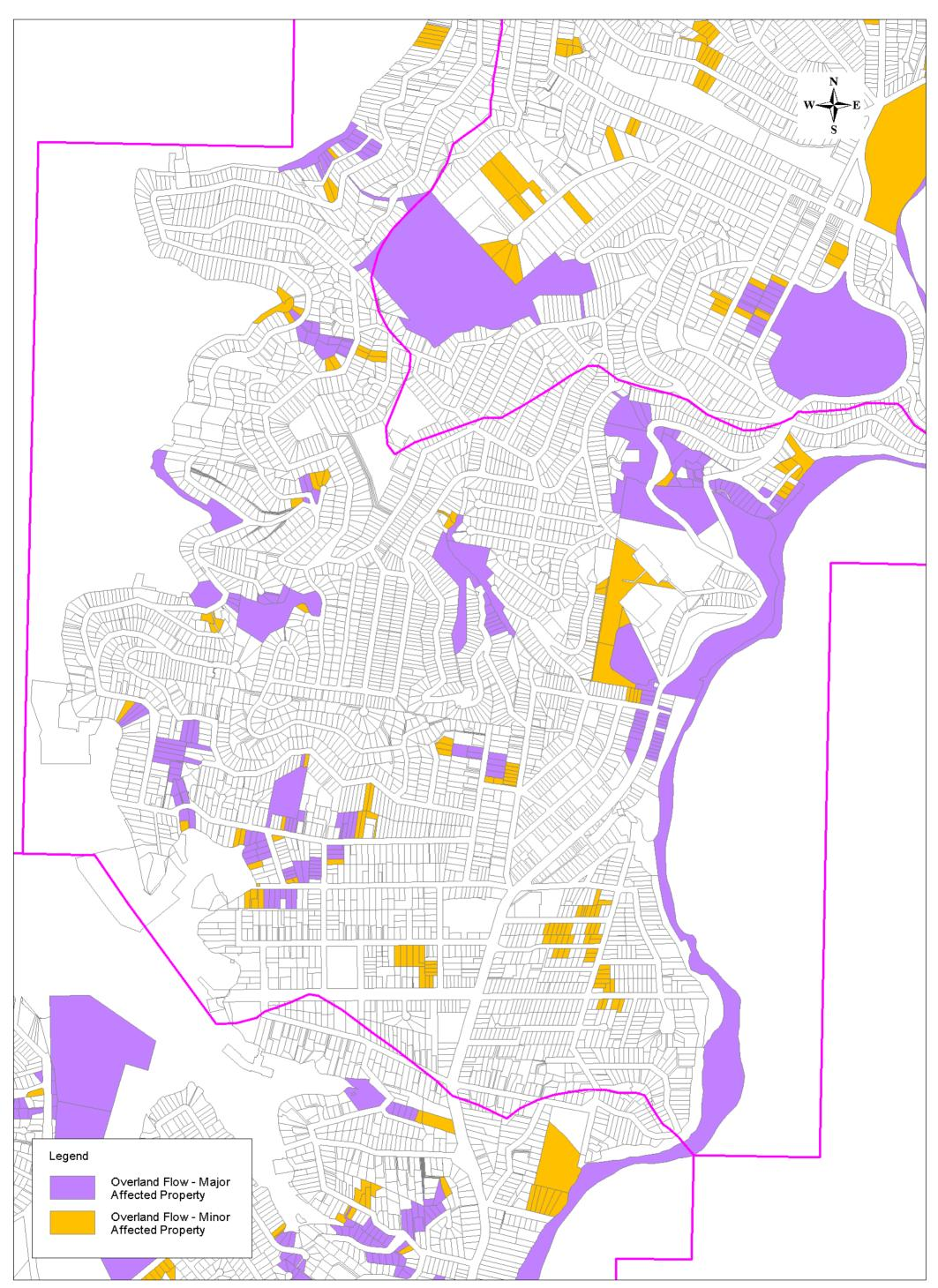




FIGURE 13.2b MODEL B - NEWPORT FPL - PROPERTY FLOODING MAP

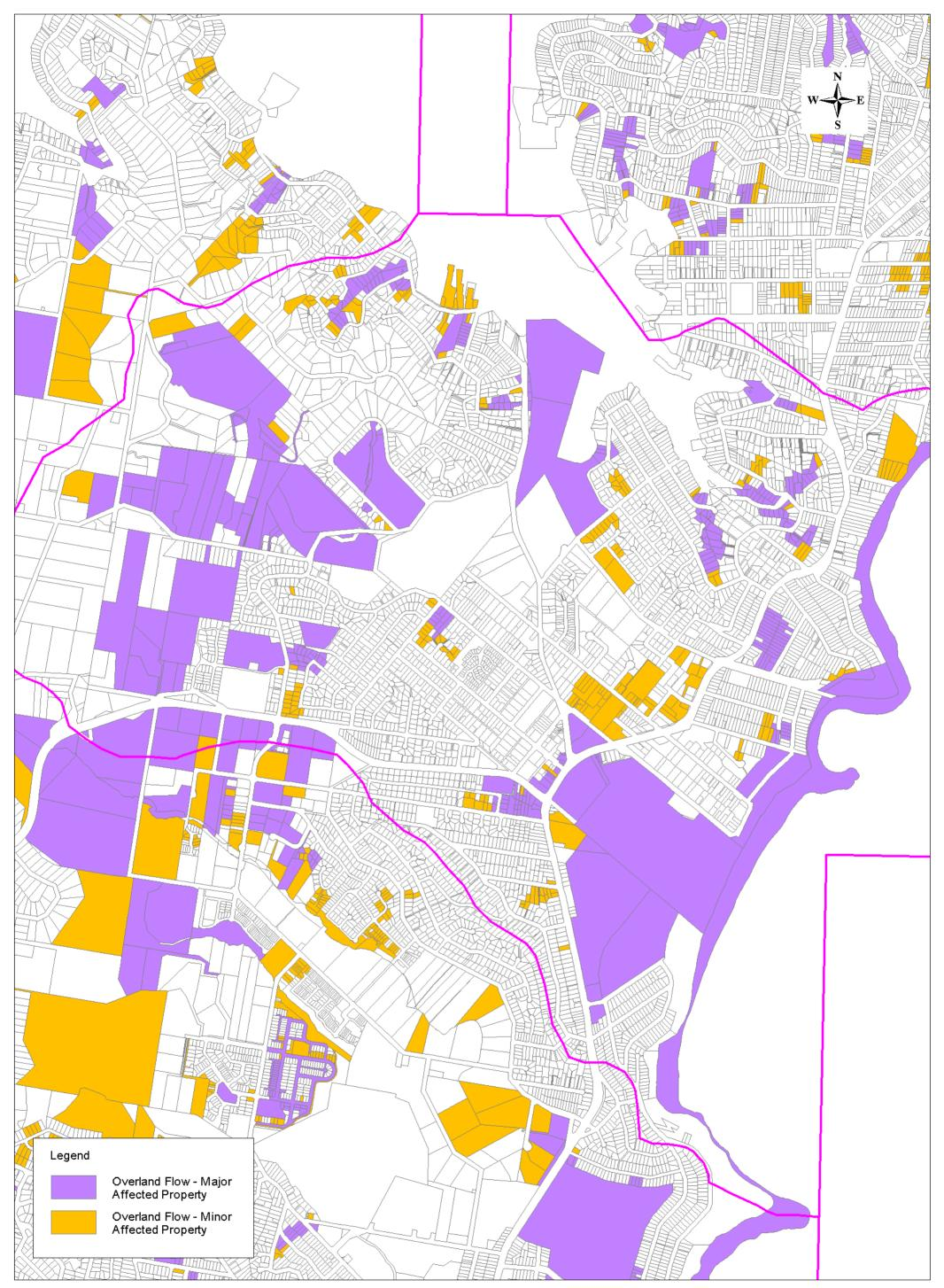




FIGURE 13.2c MODEL C - MONA VALE FPL - PROPERTY FLOODING MAP

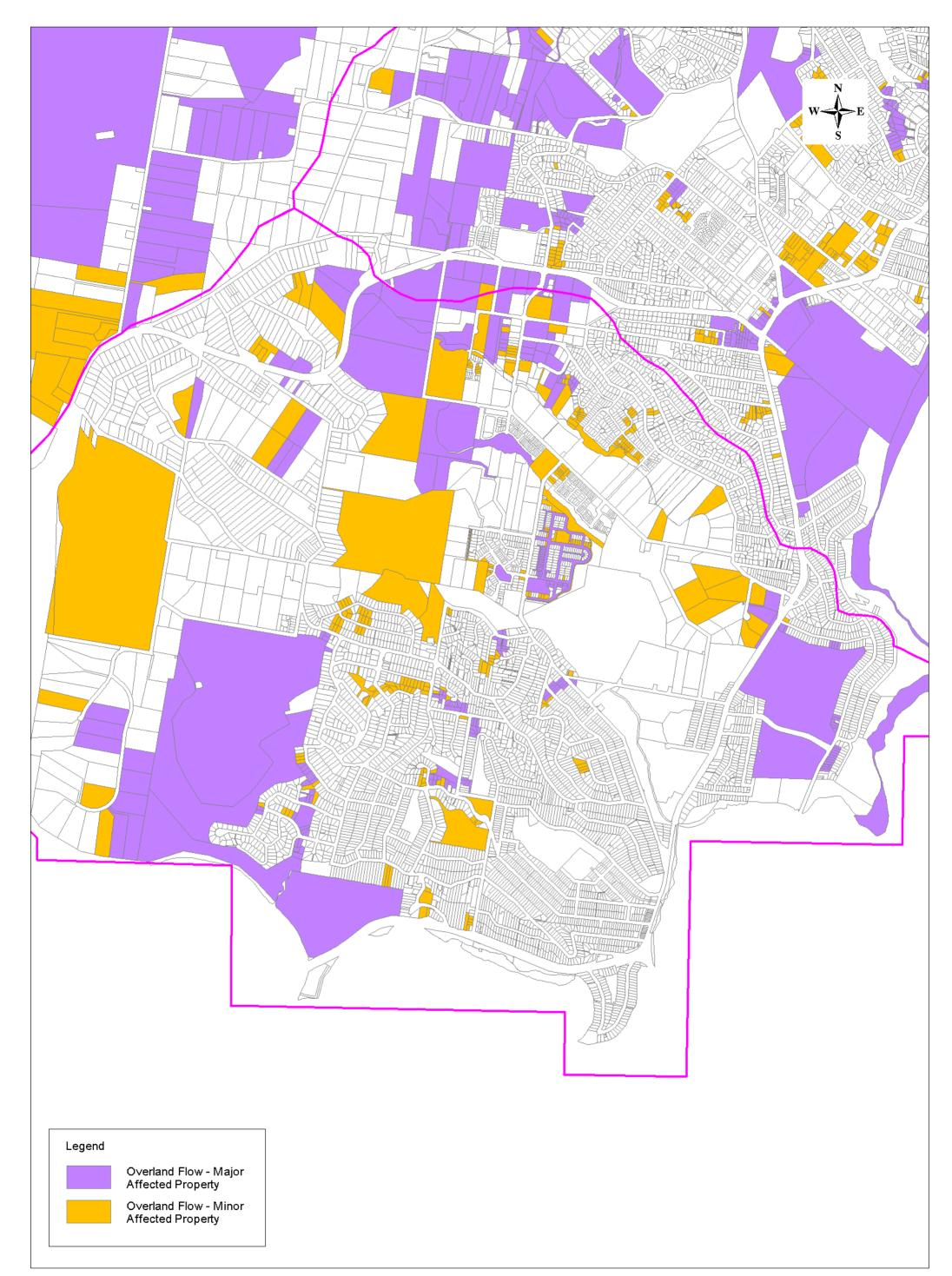




FIGURE 13.2d MODEL D - WARRIEWOOD & NARRABEEN FPL - PROPERTY FLOODING MAP

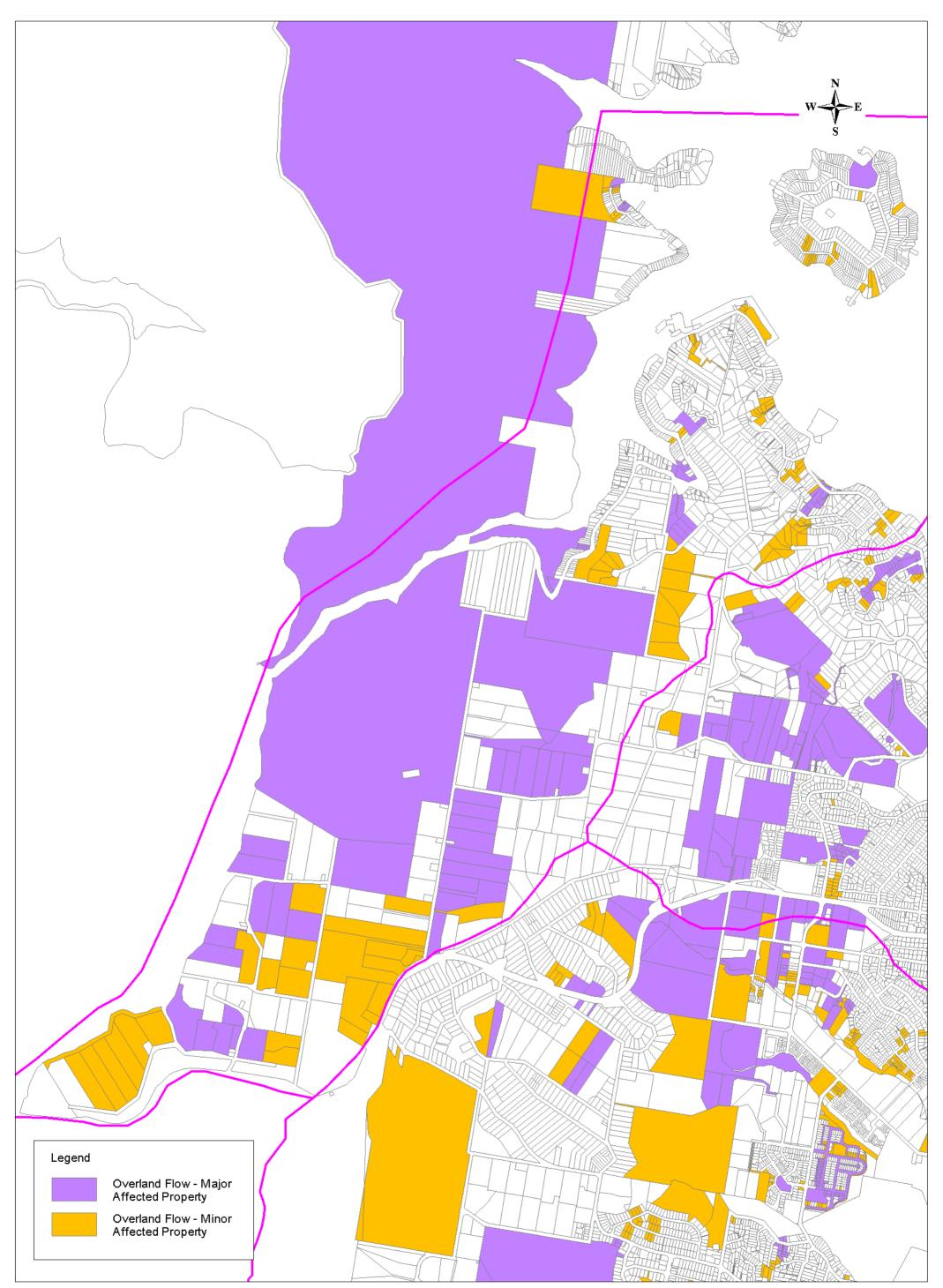




FIGURE 13.2e MODEL E - INGLESIDE FPL - PROPERTY FLOODING MAP

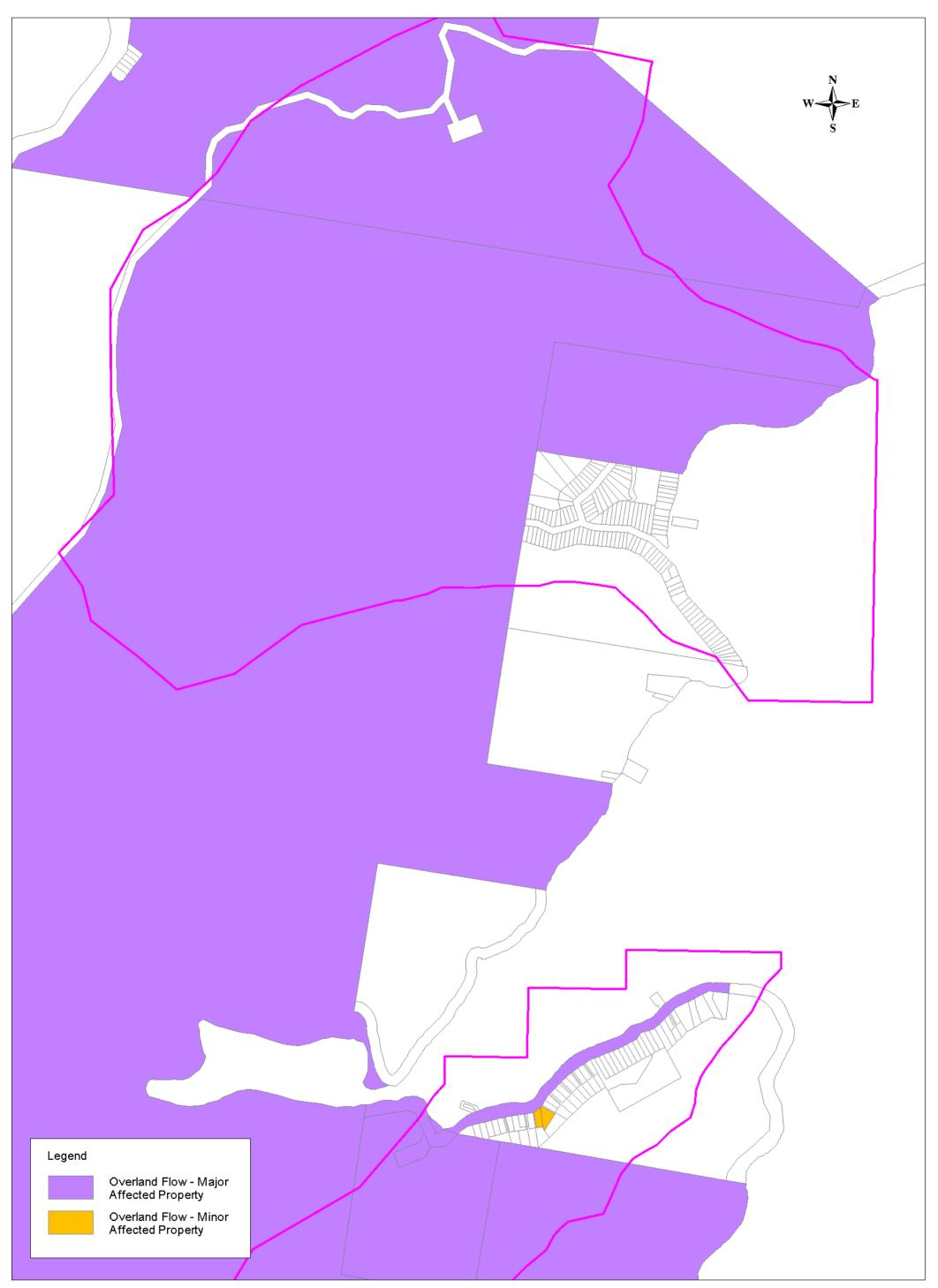




FIGURE 13.2fg MODEL F & G - GREAT MACKEREL & COASTERS RETREAT FPL - PROPERTY FLOODING MAP