


AUGUST 2014 AMENDED BY NORTHERN BEACHES COUNCIL OCTOBER 2021 TO EXTEND THE SOUTHERN EXTENT OF DOG OFF-LEASH AREA AS PER CURL CURL BEACH LANDSCAPE MASTERPLAN COUNCIL RESOLUTION 319/21



¢ .....

KEY BENEFITS	
OPEN SPACE EXISTING = 25600m2 PROPOSED = 29000m2	REMOVAL OF EXOTIC SPECIES     TO BE REPLACED WITH NATIVE     VEGETATION
NATURAL/LANDSCAPED AREA EXISTING = 36200m2 PROPOSED = 38450m2	VEGETATION AREAS TO BE FENCED OFF TO PROTECT VEGETATION AND WILDLIFE
PARKING SPACES MAIN CAR PARK EXISTING = 172 PROPOSED = 174	FOR DOG PLAY
PROPOSED = 174 SOUTH CURL CURL SLSC EXISTING = 29 PROPOSED = 33	<ul> <li>POTENTIAL FOR DOG PLAY EQUIPMENT</li> <li>ON LEASH DOG POINT AND</li> </ul>
COASTAL WALK CAR PARK EXISTING = 20 PROPOSED = 18	
PEDESTRIAN WALKS CONCRETE = 860m DECOMPOSED GRANITE = 1290m BOARDWALK = 40m	<ul> <li>AROUND OFF LEASH DOG PLAY AREA</li> <li>DECOMPOSED GRANITE MEETING POINT</li> <li>PEDESTRIAN LINK FROM BEACH</li> </ul>
LENGTH OF FENCE	<ul><li>TO ADAMS STREET OVAL AND ADJACENT PEDESTRIAN WALKS</li><li>ON LEASH DOG POINT AND</li></ul>
	<ul> <li>INFORMATION SIGN</li> <li>DECOMPOSED GRANITE SECONDARY PATH LINKING</li> </ul>
	<ul> <li>PRIMARY PATH TO DOG PLAY AREA</li> <li>OFF LEASH DOG PLAY AREA AND KICK-ABOUT SPACE.</li> <li>IMPROVEMENTS TO TURFED AREAS THROUGHOUT SITE</li> </ul>

	VEGETATION
	ENTRY FEATURE AND LINK TO CURL CURL BEACH FROM ADJACENT STREETS. CLEARING OF EXISTING VEGETATION TO CREATE VIEWS
	PRIMARY DECOMPOSED GRANITE PATH LINKING THE NORTH AND SOUTH AREAS OF THE SITE
	REPLACEMENT OF SELECTED VEGETATION TO INCREASE SURVEILLANCE INTO SITE
	INVESTIGATE NEW ENTRY OPTIONS TO IMPROVE TRAFFIC FLOW AND SAFETY
26 SPACES	START OF OFF LEASH DOG AREA. INFORMATION SIGN AND CHANGE IN SURFACE
	IMPROVED EFFICIENCY AND SURFACE OF EXISTING PARKING
	IMPROVED CONNECTIONS FROM CAR PARK AND PRIMARY PATH TO BEACH
	EXTENSION OF GREEN SPACE WITH NEW SHELTERS AND BBQ FACILITIES TO CREATE VIEWING AREA
	PRIMARY CONCRETE PATH CONNECTION THROUGH SITE. CREATING SEPARATION FROM SAND DUNES
	BUS STOP TO REMAIN IN EXISTING LOCATION
	RAISED ACCESSIBLE RAMP ABOVE EXISTING DUNE VEGETATION

	••••• FUTURE RESURFACING OF EXISTING PROMENADE IN FRONT OF SOUTH CURL CURL SLSC AND
	FUTURE RESURFACING OF EXISTING CARPARK AND LOADING ZONE
A JISS SPACES	COASTAL WALK TO CURL CURL
IB SPACES	BEACH WALK IMPROVED EFFICIENCY AND SURFACE OF EXISTING PARKING
ROUPSS WARRINGAH COUNCIL CURL BEACH LANDSCAPE MASTERPLAN	I BEACHES COUNCIL ID THE SOUTHERN ASH AREA AS PER

### **CURL CURL BEACH** LANDSCAPE MASTERPLAN - DOG PLAY AREAS

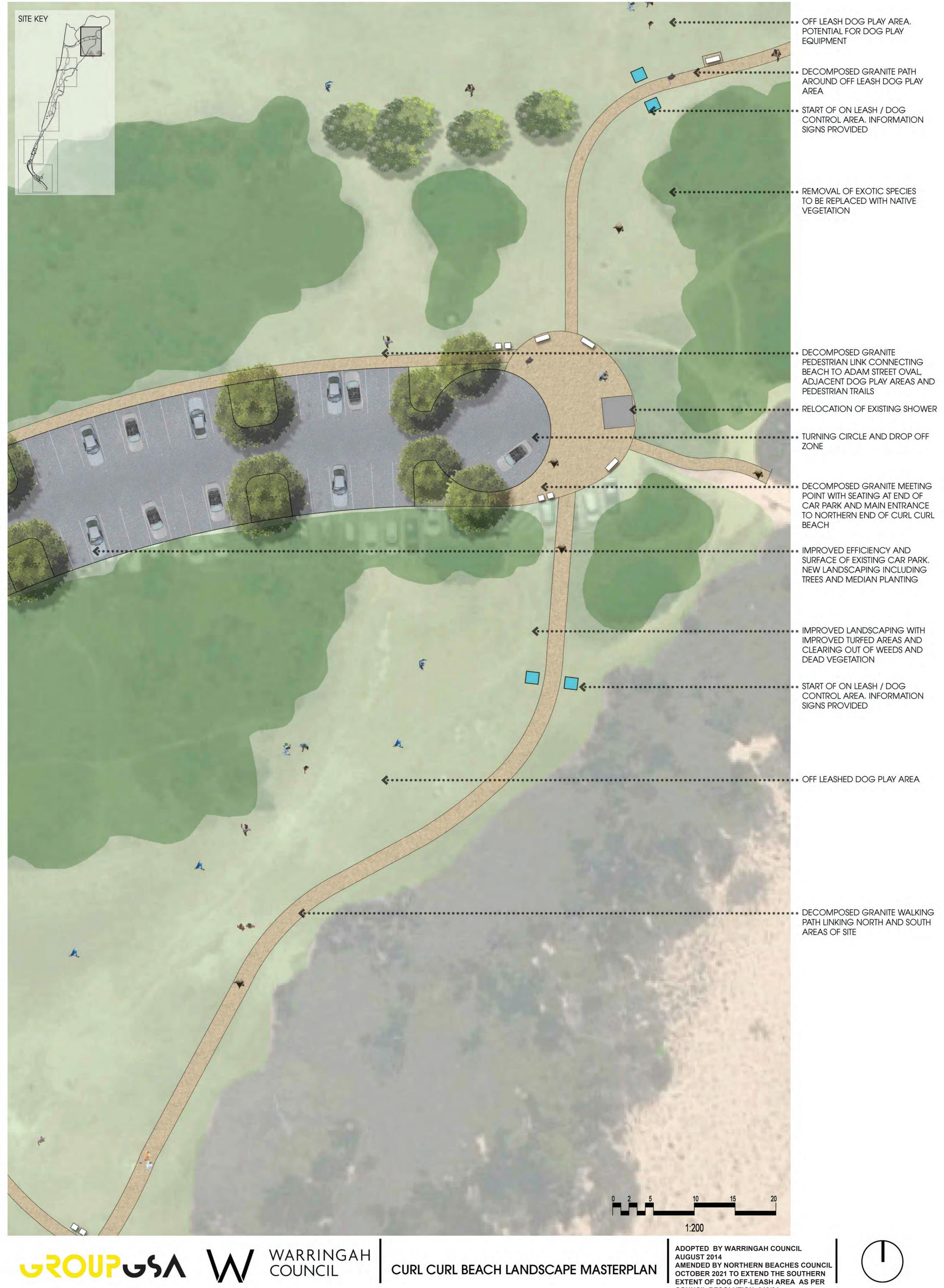


ADOPTED BY WARRINGAH COUNCIL AUGUST 2014 AMENDED BY NORTHERN BEACHES COUNCIL OCTOBER 2021 TO EXTEND THE SOUTHERN EXTENT OF DOG OFF-LEASH AREA AS PER COUNCIL RESOLUTION 319/21

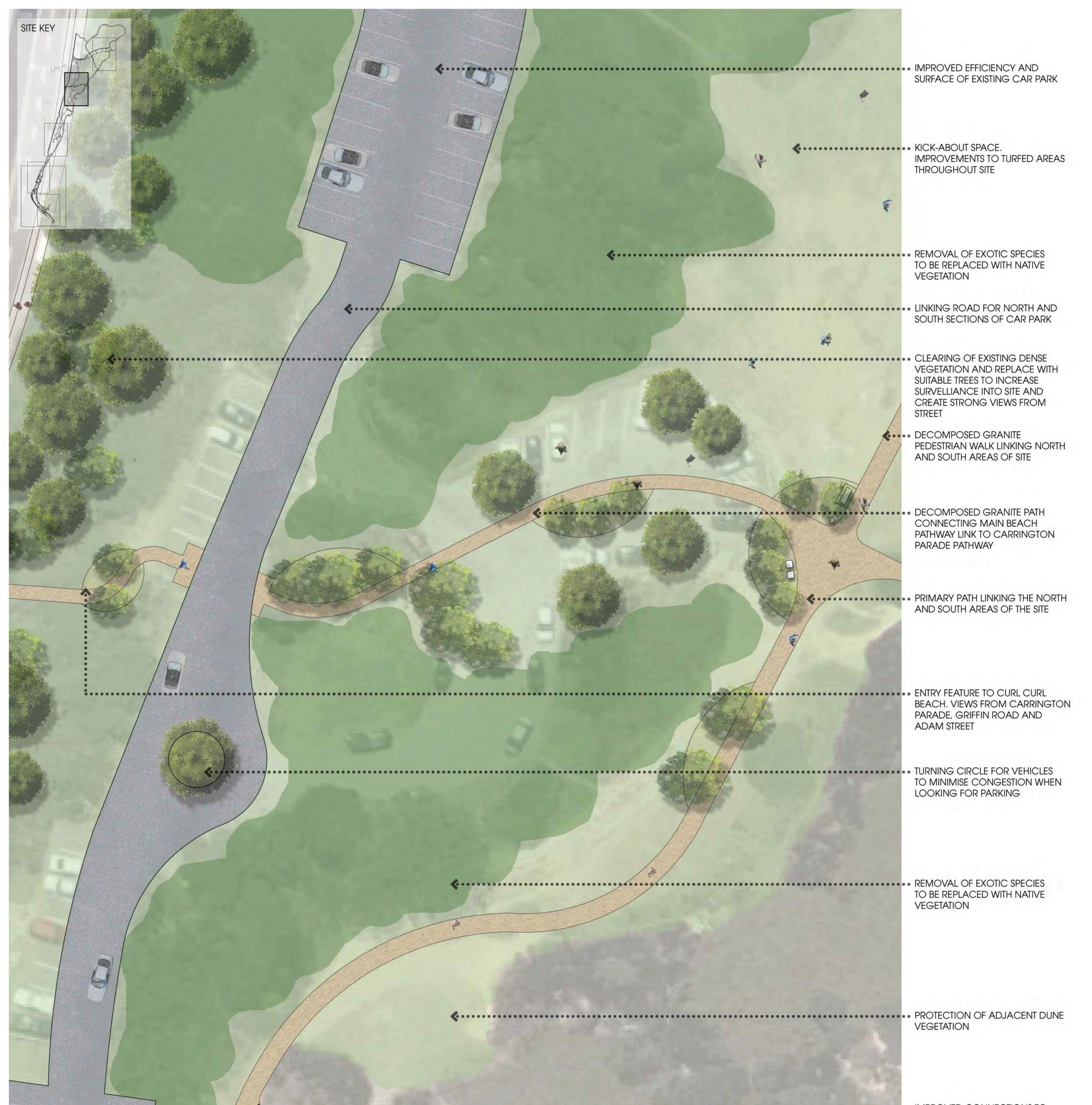


COUPUSA WARRINGAH

CURL CURL BEACH LANDSCAPE MASTERPLAN



EXTENT OF DOG OFF-LEASH AREA AS PER COUNCIL RESOLUTION 319/21



 IMPROVED CONNECTIONS TO 


BEACH WALKWAYS

•••••••••••••••••• IMPROVED EFFICIENCY AND **.**.......... SURFACE OF EXISTING CAR PARK

CURL CURL BEACH LANDSCAPE MASTERPLAN



COUPSSA WARRINGAH COUNCIL







IMPROVED OUTDOOR DINING

•••••• NEW STAIR CONNECTION FROM CARRINGTON PARADE. SEPARATING PEDESTRIAN AND VEHICULAR ACCESS ADJUSTED ENTRY RAMP TO CAR PARK FROM CARRINGTON PARADE TO ACCOMMODATE NEW PEDESTRIAN CONNECTION •••••• SCREENING FOR EXISTING BIN STORAGE AREA ••••••• IMPROVED EFFICIENCY AND SURFACE OF EXISTING PARKING AREA AND LOADING ZONE ••••• FUTURE RESURFACING OF EXISTING PROMENADE AND CONNECTION TO ROCK POOL •••••••• 1:13 ACCESSIBLE RAMP CONNECTING TOP CAR PARK WIDENING OF EXISTING STAIRS TO **ROCK POOL** 

•••••• VIEWING POINT WITH SEATING

•••••••••• 1:13 ACCESSIBLE RAMP CONNECTING EXISTING COASTAL WALK TO CURL CURL BEACH AND PROPOSED PEDESTRIAN LINK

NEW RETAINING WALL TO ALLOW FOR RECONFIGURATION OF CAR PARK

> ••••• NEW VIEWING AREA AND MEETING POINT AT END/BEGINNING OF COASTAL WALK

> > IMPROVED EFFICIENCY AND SURFACE OF EXISTING CAR PARK ALLOWING EASY TURN AROUND POINT

WARRINGAH COUNCIL JCOUPUSS W CURL CURL BEACH LANDSCAPE MASTERPLAN

1 117

2....



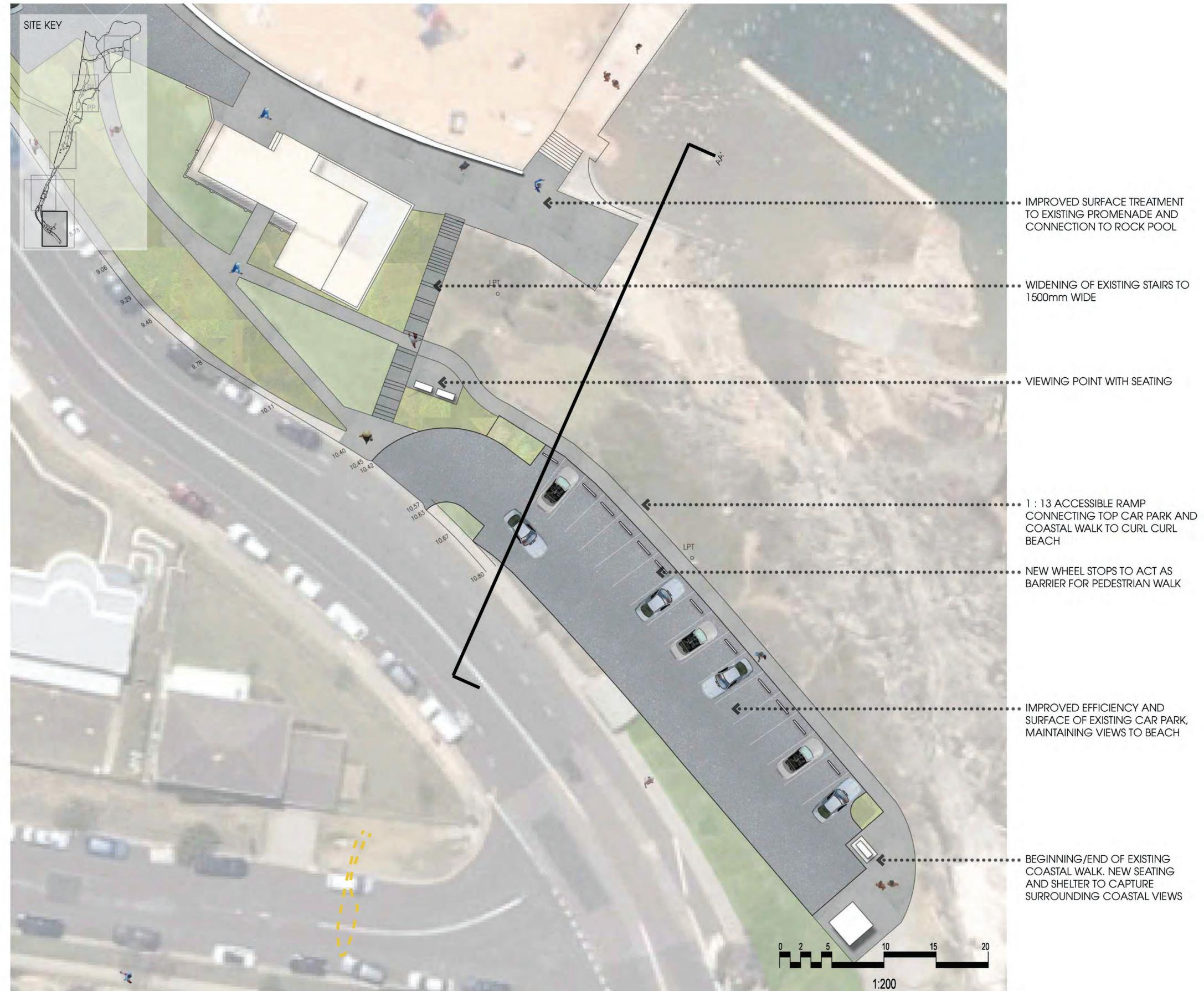




SECTION AA' - 1 : 100

# COUNCIL CURL CURL BEACH LANDSCAPE MASTERPLAN





## COUNCIL CURL CURL BEACH LANDSCAPE MASTERPLAN

